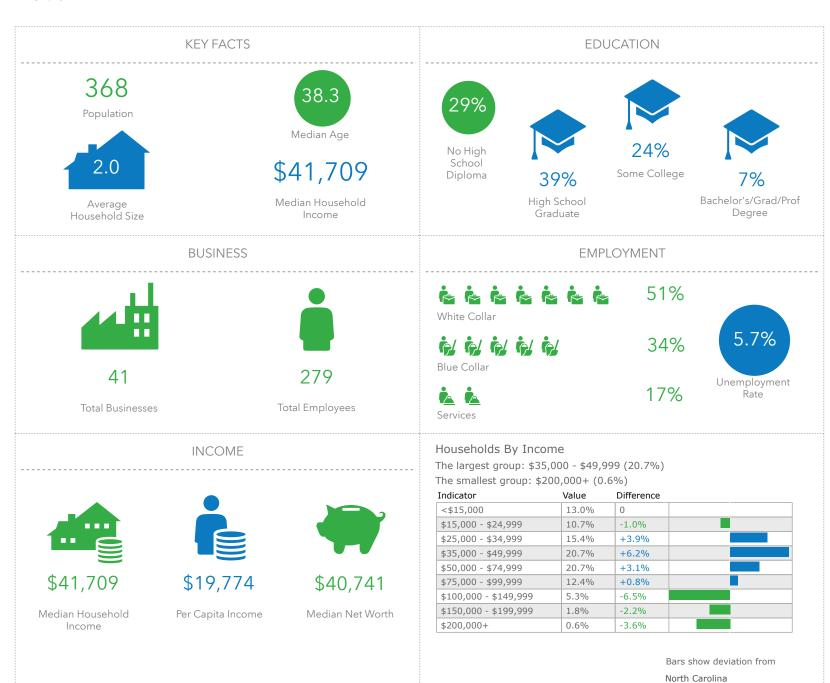
Key Facts

Bunn Town, NC Bunn Town, NC (3708860) Geography: Place



Prepared by Esri

Bars show deviation from

North Carolina

Butner Town, NC Butner Town, NC (3709360) Geography: Place

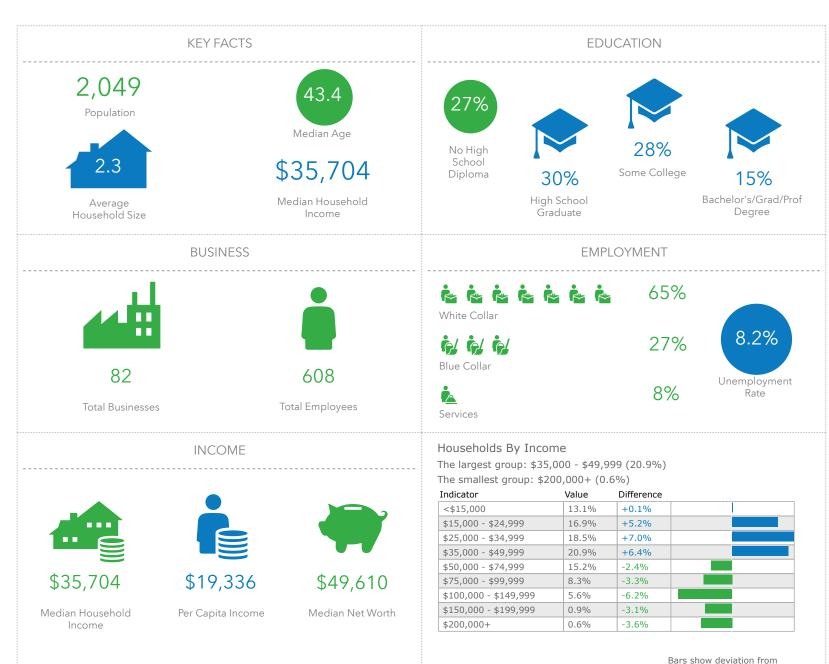
KEY FACTS EDUCATION 7,711 39.3 21% Population Median Age No High School 2.6 \$44,998 Some College Diploma Bachelor's/Grad/Prof Median Household High School Average Graduate Degree Income Household Size **BUSINESS EMPLOYMENT** 58% White Collar 6.0% 24% Blue Collar 262 8,519 Unemployment 17% Rate **Total Businesses** Total Employees Services Households By Income INCOME The largest group: \$50,000 - \$74,999 (19.5%) The smallest group: \$200,000+ (0.1%) Indicator Value Difference <\$15,000 12.0% -1.0% \$15,000 - \$24,999 14.2% +2.5% -0.7% \$25,000 - \$34,999 10.8% \$35,000 - \$49,999 17.6% +3.1% 19.5% +1.9% \$50,000 - \$74,999 \$44,998 \$21,742 \$58,199 \$75,000 - \$99,999 12.7% +1.1% \$100,000 - \$149,999 10.2% -1.6% \$150,000 - \$199,999 2.8% -1.2% Median Household Per Capita Income Median Net Worth Income \$200,000+ 0.1% -4.1%

North Carolina

Creedmoor City, NC Creedmoor City, NC (3715320) Geography: Place

KEY FACTS EDUCATION 4,172 40.6 Population Median Age No High School \$55,759 Some College Diploma Bachelor's/Grad/Prof Median Household High School Average Graduate Degree Income Household Size **BUSINESS EMPLOYMENT** 70% White Collar 7.1% 17% Blue Collar 141 1,120 Unemployment 13% Rate **Total Businesses** Total Employees Services Households By Income INCOME The largest group: \$50,000 - \$74,999 (20.8%) The smallest group: \$200,000+ (1.9%) Indicator Value Difference <\$15,000 12.5% -0.5% \$15,000 - \$24,999 8.1% -3.6% 9.6% -1.9% \$25,000 - \$34,999 \$35,000 - \$49,999 13.3% -1.2% \$50,000 - \$74,999 20.8% +3.2% \$55,759 \$26,270 \$88,304 \$75,000 - \$99,999 16.9% +5.3% \$100,000 - \$149,999 12.9% +1.1% \$150,000 - \$199,999 4.1% +0.1% Median Household Per Capita Income Median Net Worth Income \$200,000+ 1.9% -2.3%

Franklinton Town, NC Franklinton Town, NC (3724720) Geography: Place



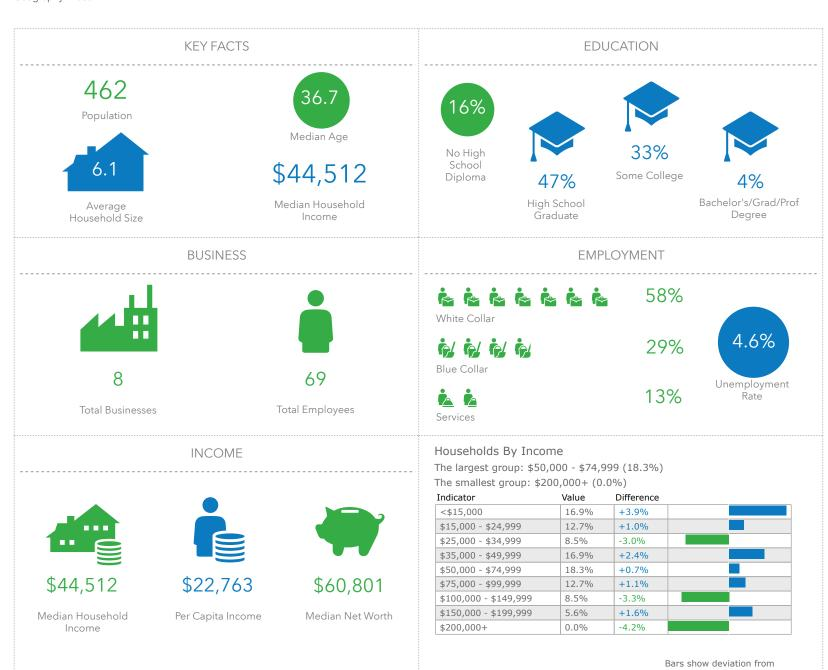
North Carolina

Henderson City, NC Henderson City, NC (3730660) Geography: Place

KEY FACTS EDUCATION 14,793 40.6 Population Median Age No High School 2.4 \$25,222 Some College Diploma Bachelor's/Grad/Prof Median Household High School Average Graduate Degree Income Household Size **BUSINESS EMPLOYMENT** 60% White Collar 10.0% 25% Blue Collar 936 11,051 Unemployment 14% Rate **Total Businesses** Total Employees Services Households By Income INCOME The largest group: <\$15,000 (28.0%) The smallest group: \$200,000+ (1.4%) Indicator Value Difference <\$15,000 28.0% +15.0% \$15,000 - \$24,999 21.7% +10.0% 10.8% -0.7% \$25,000 - \$34,999 \$35,000 - \$49,999 12.7% -1.8% \$50,000 - \$74,999 11.7% -5.9% \$25,222 \$17,865 \$13,170 \$75,000 - \$99,999 6.9% -4.7% \$100,000 - \$149,999 5.2% -6.6% \$150,000 - \$199,999 1.5% -2.5% Median Household Per Capita Income Median Net Worth Income \$200,000+ 1.4% -2.8%

Key Facts

Kittrell Town, NC Kittrell Town, NC (3736020) Geography: Place

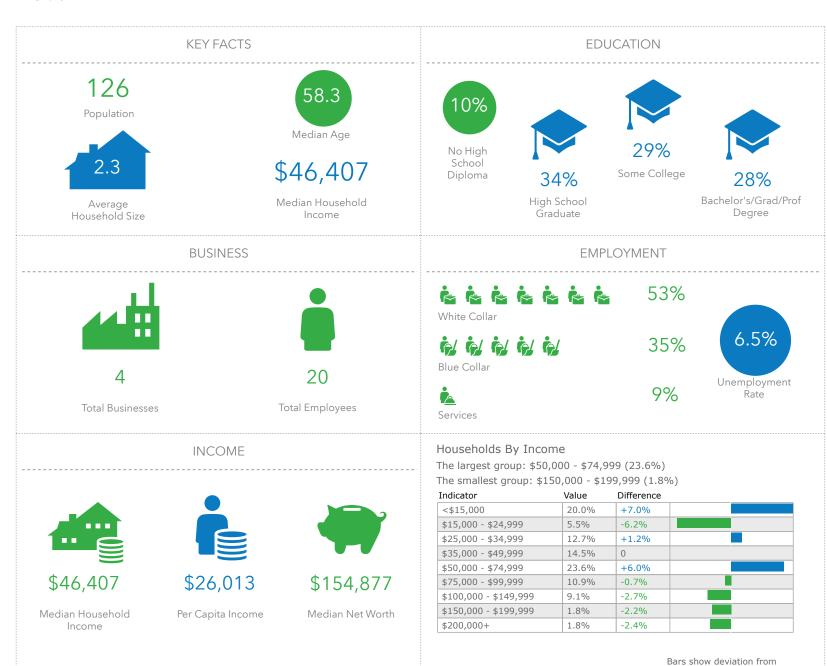


North Carolina

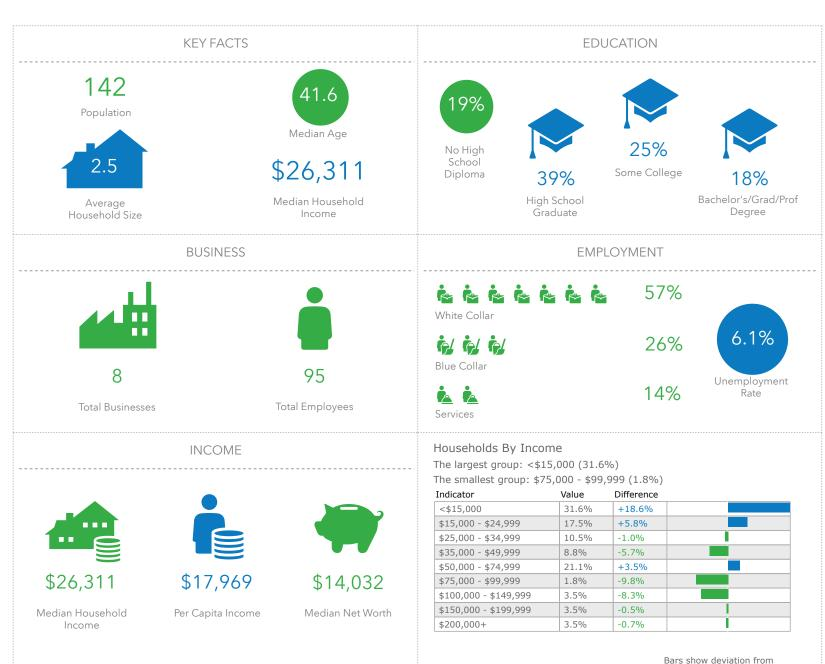
Louisburg Town, NC Louisburg Town, NC (3739360) Geography: Place

KEY FACTS EDUCATION 3,443 39.6 Population Median Age No High School \$38,428 Some College Diploma Bachelor's/Grad/Prof Median Household High School Average Graduate Degree Income Household Size **BUSINESS EMPLOYMENT** 56% White Collar 13.8% 28% Blue Collar 361 3,457 Unemployment 17% Rate **Total Businesses** Total Employees Services Households By Income INCOME The largest group: <\$15,000 (20.7%) The smallest group: \$200,000+ (1.7%) Indicator Value Difference <\$15,000 20.7% +7.7% \$15,000 - \$24,999 12.9% +1.2% +1.5% \$25,000 - \$34,999 13.0% \$35,000 - \$49,999 12.1% -2.4% \$50,000 - \$74,999 15.0% -2.6% \$38,428 \$27,276 \$24,422 \$75,000 - \$99,999 11.1% -0.5% \$100,000 - \$149,999 10.2% -1.6% \$150,000 - \$199,999 3.4% -0.6% Median Household Per Capita Income Median Net Worth Income \$200,000+ 1.7% -2.5%

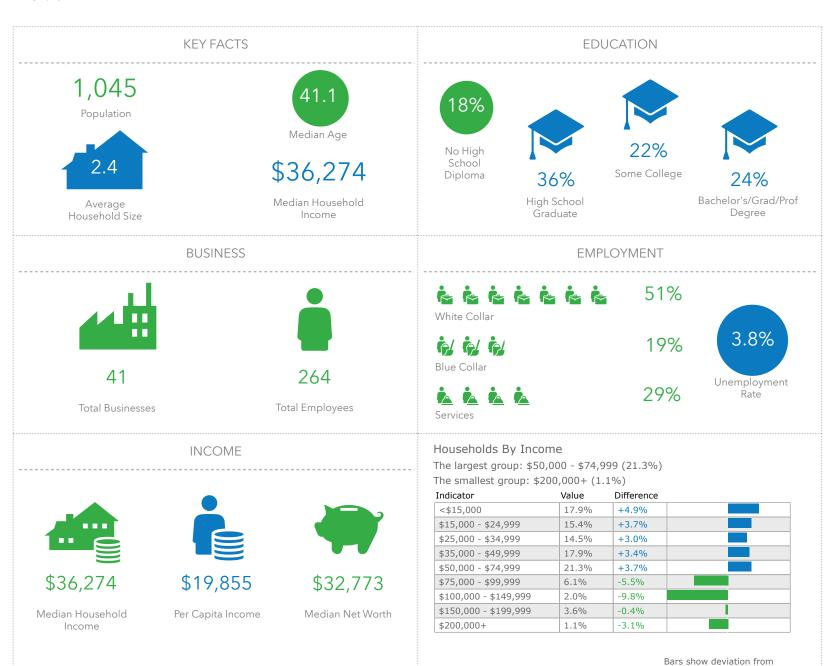
Macon Town, NC Macon Town, NC (3740540) Geography: Place



Middleburg Town, NC Middleburg Town, NC (3742640) Geography: Place



Norlina Town, NC Norlina Town, NC (3747240) Geography: Place



North Carolina

Oxford City, NC Oxford City, NC (3749800) Geography: Place

KEY FACTS EDUCATION 8,301 43.0 23% Population Median Age No High School 2.4 \$38,696 Some College Diploma Bachelor's/Grad/Prof Median Household High School Average Graduate Degree Income Household Size **BUSINESS EMPLOYMENT** 64% White Collar 10.0% 24% Blue Collar 506 4,934 Unemployment 12% Rate **Total Businesses** Total Employees Services Households By Income INCOME The largest group: <\$15,000 (19.1%) The smallest group: \$150,000 - \$199,999 (2.4%) Indicator Value Difference <\$15,000 19.1% +6.1% \$15,000 - \$24,999 13.9% +2.2% +1.6% \$25,000 - \$34,999 13.1% \$35,000 - \$49,999 12.6% -1.9% \$50,000 - \$74,999 17.0% -0.6% \$38,696 \$23,855 \$25,171 \$75,000 - \$99,999 9.4% -2.2% \$100,000 - \$149,999 9.6% -2.2% \$150,000 - \$199,999 2.4% -1.6% Median Household Per Capita Income Median Net Worth Income \$200,000+ 2.9% -1.3%

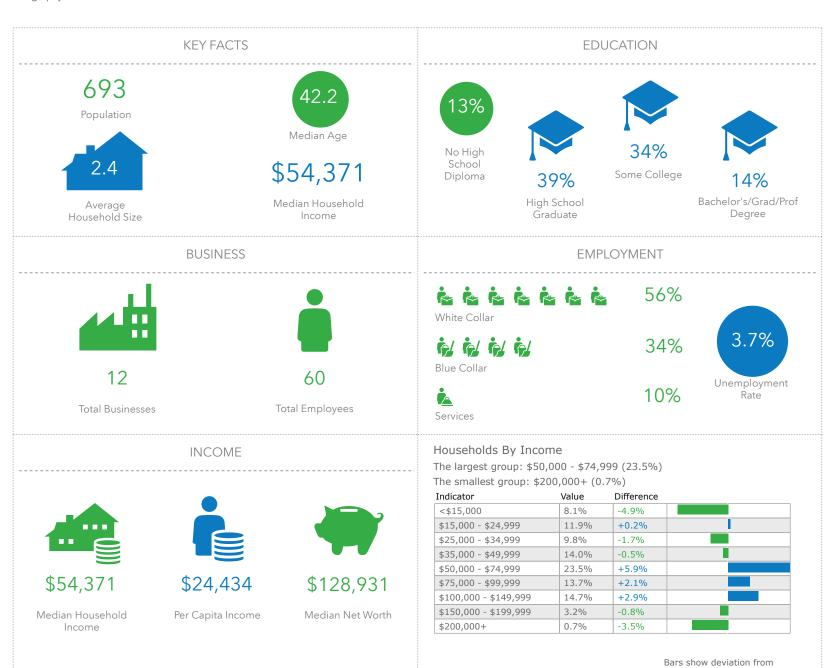
North Carolina

Roxboro City, NC Roxboro City, NC (3758160) Geography: Place

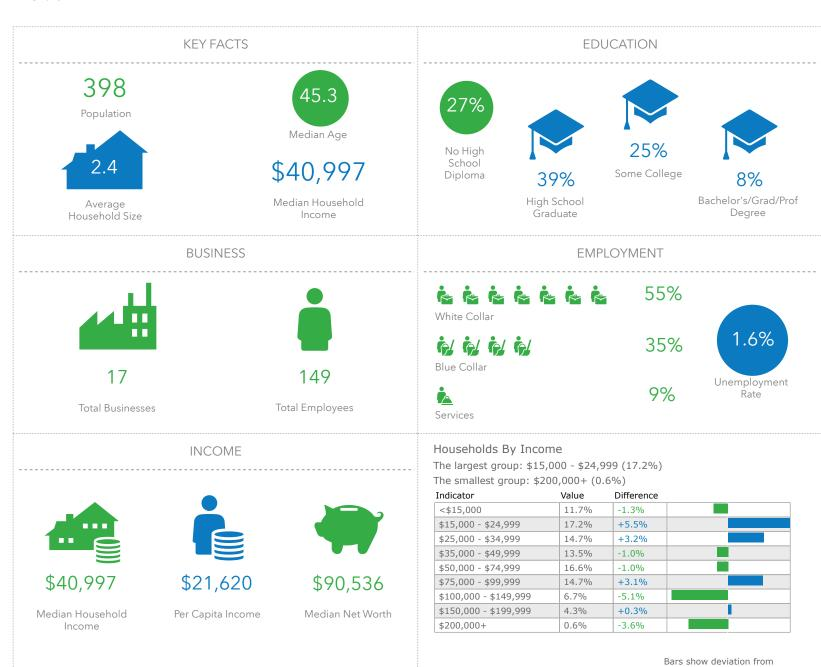
KEY FACTS EDUCATION 8,433 42.7 25% Population Median Age No High School \$34,356 Some College Diploma Bachelor's/Grad/Prof Median Household High School Average Graduate Degree Income Household Size **BUSINESS EMPLOYMENT** 53% White Collar 11.1% 34% Blue Collar 655 7,302 Unemployment 13% Rate **Total Businesses** Total Employees Services Households By Income INCOME The largest group: <\$15,000 (21.4%) The smallest group: \$200,000+ (1.0%) Indicator Value Difference <\$15,000 21.4% +8.4% \$15,000 - \$24,999 15.8% +4.1% +1.9% \$25,000 - \$34,999 13.4% \$35,000 - \$49,999 16.8% +2.3% \$50,000 - \$74,999 15.6% -2.0% \$34,356 \$20,046 \$17,457 \$75,000 - \$99,999 9.0% -2.6% \$100,000 - \$149,999 4.8% -7.0% \$150,000 - \$199,999 2.0% -2.0% Median Household Per Capita Income Median Net Worth Income \$200,000+ 1.0% -3.2%

Key Facts

Stem Town, NC Stem Town, NC (3764940) Geography: Place



Stovall Town, NC Stovall Town, NC (3765320) Geography: Place



North Carolina

Warrenton Town, NC Warrenton Town, NC (3771100) Geography: Place

KEY FACTS EDUCATION 823 Population Median Age No High School \$32,078 Some College Diploma Bachelor's/Grad/Prof Median Household High School Average Graduate Degree Income Household Size **BUSINESS EMPLOYMENT** 66% White Collar 5.5% 17% Blue Collar 158 1,138 Unemployment 17% Rate **Total Businesses** Total Employees Services Households By Income INCOME The largest group: <\$15,000 (21.5%) The smallest group: \$200,000+ (0.7%) Indicator Value Difference <\$15,000 21.5% +8.5% \$15,000 - \$24,999 16.2% +4.5% 16.0% +4.5% \$25,000 - \$34,999 \$35,000 - \$49,999 16.9% +2.4% \$50,000 - \$74,999 15.5% -2.1% \$32,078 \$18,016 \$29,353 \$75,000 - \$99,999 7.9% -3.7% \$100,000 - \$149,999 4.3% -7.5% \$150,000 - \$199,999 1.0% -3.0% Median Household Per Capita Income Median Net Worth Income \$200,000+ 0.7% -3.5%

Youngsville Town, NC Youngsville Town, NC (3776200) Geography: Place

